

SQ.MT.

99.69

58.74

58.74

16.03

174.46

0.00

0.00

0.00

174.46

135.47

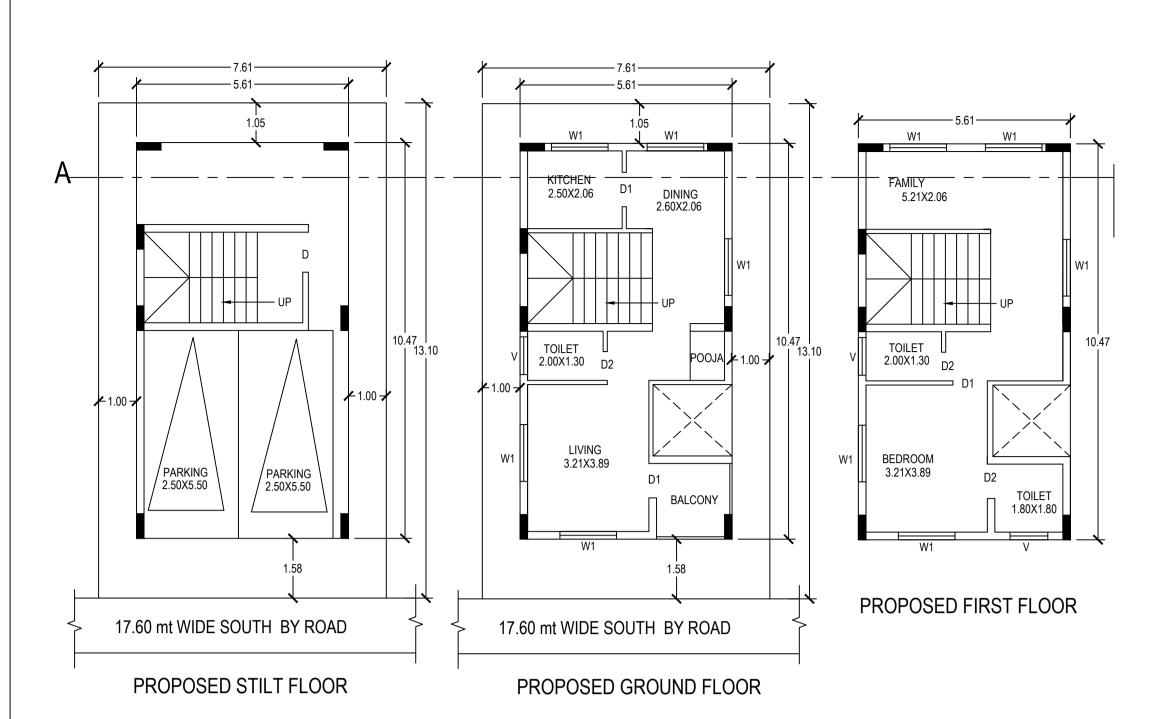
135.47

135.47

38.99

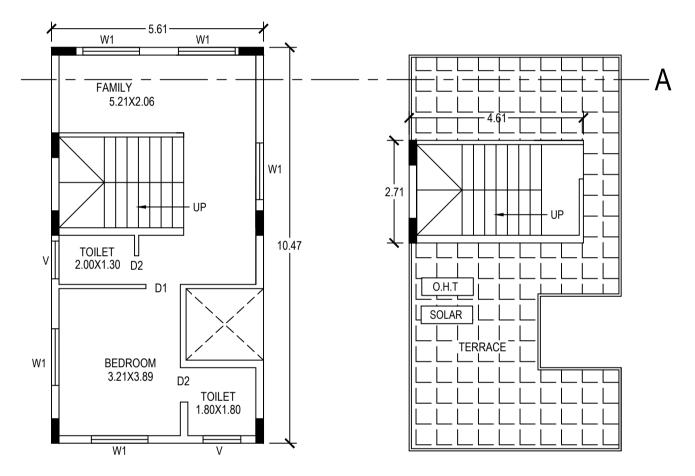
235.58

235.58

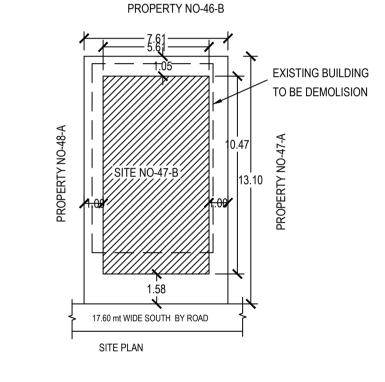


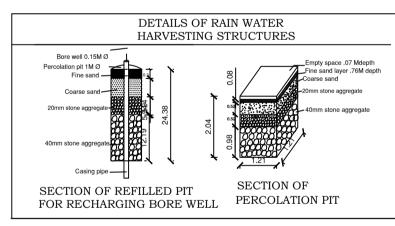
PROPOSED TERRACE FLOOR

SECTION-AA



PROPOSED SECOND FLOOR





S.B.M. PARAPETWALL

0.20.M THICK

R. C. C. ROOF

0.15 M THICK

S.B.M. WALL

0.20.M THICK

0.15 M THICK

S.B.M. WALL

0.20.M THICK

R. C. C. ROOF

0.15 M THICK

S.B.M. WALL

0.20.M THICK

R. C. C. ROOF

0.15 M THICK

S.B.M. WALL

0.20.M THICK

Terrace Floor 12.49 12.49 0.00 0.00 Second Floor 54.78 7.92 2.56 0.00 First Floor 54.78 7.92 2.56 0.00 Ground Floor 54.79 7.92 0.00 0.00 Stilt Floor 58.74 12.74 0.00 46.00 Total: 235.58 48.99 5.12 46.00 Total Number of Same Blocks 1	Floor Name	Total Built Up Area (Sq.mt.)	De	educt	tions (Area in S	Propose Area (Sq.mt.)		
Second Floor 54.78 7.92 2.56 0.00 First Floor 54.78 7.92 2.56 0.00 Ground Floor 54.79 7.92 0.00 0.00 Stilt Floor 58.74 12.74 0.00 46.00 Total: 235.58 48.99 5.12 46.00 Total Number of Same Blocks 1			StairCa	se	Void	Parking	Re	si.
First Floor 54.78 7.92 2.56 0.00 Ground Floor 54.79 7.92 0.00 0.00 Still Floor 58.74 12.74 0.00 46.00 Total: 235.58 48.99 5.12 46.00 Total Number of Same Blocks 1 :	Terrace Floor	12.49	12.	.49	0.00	0.00		0
Ground Floor 54.79 7.92 0.00 0.00 Stilt Floor 58.74 12.74 0.00 46.00 Total: 235.58 48.99 5.12 46.00 Total Number of Same Blocks 1	Second Floor	54.78	7.	.92	2.56	0.00		44
Stilt Floor 58.74 12.74 0.00 46.00 Total: 235.58 48.99 5.12 46.00 Total Number of Same Blocks 1	First Floor	54.78	7.	.92	2.56	0.00		44
Total: 235.58 48.99 5.12 46.00 Total Number of Same Blocks 1 :	Ground Floor	54.79	7.	.92	0.00	0.00		46
Total Number of Same Blocks 1	Stilt Floor	58.74	12.	.74	0.00	46.00		0
of Same Blocks 1	Total:	235.58	48.	.99	5.12	46.00		135
		1						
Total: 235.58 48.99 5.12 46.00	Total:	235.58	48.	.99	5.12	46.00		135
Total: 235.58 48.99 5.12 46.00 SCHEDULE OF JOINERY:	: Total:	235.58		.99	5.12	46.00		
		NAMI	E		LENGTH	HEI	GHT	
BLOCK NAME NAME LENGTH HEIGHT	A1 (A1)	d2			0.75	2	10	

IOINERY:			
JOHNLINI.			
NAME	LENGTH	HEIGHT	NOS
٧	1.20	1.20	09
W	1.80	1.20	32
	V	NAME LENGTH v 1.20	NAME LENGTH HEIGHT v 1.20 1.20

UnitPUIA Table for Plack : A1 (A1)

UnitBUA Table	e for Block :	A1 (A1)				
FLOOR	Name	UnitBUA Type	UnitBUA Area	Carpet Area	No. of Rooms	No. of Tenement
GROUND FLOOR PLAN	SPLIT gf	FLAT	159.23	159.23	3	1
FIRST FLOOR PLAN	SPLIT gf	FLAT	0.00	0.00	4	0
SECOND FLOOR PLAN	SPLIT gf	FLAT	0.00	0.00	4	0
Total:	-	-	159.23	159.23	11	1

Approval Condition:

This Plan Sanction is issued subject to the following conditions

The debris shall be removed and transported to near by dumping yard.

1.The sanction is accorded for.

a). Consisting of 'Block - A1 (A1) Wing - A1-1 (A1) Consisting of STILT, GF+2UF'. 2. The sanction is accorded for Plotted Resi development A1 (A1) only. The use of the building shall not deviate to any other use.

3. Car Parking reserved in the plan should not be converted for any other purpose. 4.Development charges towards increasing the capacity of water supply, sanitary and power main has to be paid to BWSSB and BESCOM if any.

5. Necessary ducts for running telephone cables, cubicles at ground level for postal services & space for dumping garbage within the premises shall be provided. 6. The applicant shall construct temporary toilets for the use of construction workers and it should be

demolished after the construction. 7. The applicant shall INSURE all workmen involved in the construction work against any accident / untoward incidents arising during the time of construction. 8. The applicant shall not stock any building materials / debris on footpath or on roads or on drains.

9. The applicant / builder is prohibited from selling the setback area / open spaces and the common facility areas, which shall be accessible to all the tenants and occupants. 10. The applicant shall provide a space for locating the distribution transformers & associated equipment as per K.E.R.C (Es& D) code leaving 3.00 mts. from the building within the premises. 11. The applicant shall provide a separate room preferably 4.50 x 3.65 m in the basement for installation of telecom equipment and also to make provisions for telecom services as per Bye-law No.

12. The applicant shall maintain during construction such barricading as considered necessary to prevent dust, debris & other materials endangering the safety of people / structures etc. in & around the site.

13. Permission shall be obtained from forest department for cutting trees before the commencement of the work.

14.License and approved plans shall be posted in a conspicuous place of the licensed premises. The building license and the copies of sanctioned plans with specifications shall be mounted on a frame and displayed and they shall be made available during inspections.

15.If any owner / builder contravenes the provisions of Building Bye-laws and rules in force, the Architect / Engineer / Supervisor will be informed by the Authority in the first instance, warned in the second instance and cancel the registration if the same is repeated for the third time. 16. Technical personnel, applicant or owner as the case may be shall strictly adhere to the duties and responsibilities specified in Schedule - IV (Bye-law No. 3.6) under sub section IV-8 (e) to (k). 17. The building shall be constructed under the supervision of a registered structural engineer. 18.On completion of foundation or footings before erection of walls on the foundation and in the case of columnar structure before erecting the columns "COMMENCEMENT CERTIFICATE" shall be obtained.

19. Construction or reconstruction of the building should be completed before the expiry of five years from the date of issue of license & within one month after its completion shall apply for permission to occupy the building. 20. The building should not be occupied without obtaining "OCCUPANCY CERTIFICATE" from the

competent authority. 21. Drinking water supplied by BWSSB should not be used for the construction activity of the

22. The applicant shall ensure that the Rain Water Harvesting Structures are provided & maintained

in good repair for storage of water for non potable purposes or recharge of ground water at all times having a minimum total capacity mentioned in the Bye-law 32(a). 23. The building shall be designed and constructed adopting the norms prescribed in National Building Code and in the "Criteria for earthquake resistant design of structures" bearing No. IS 1893-2002 published by the Bureau of Indian Standards making the building resistant to earthquake.

24. The applicant should provide solar water heaters as per table 17 of Bye-law No. 29 for the 25. Facilities for physically handicapped persons prescribed in schedule XI (Bye laws - 31) of Building bye-laws 2003 shall be ensured.

26. The applicant shall provide at least one common toilet in the ground floor for the use of the visitors / servants / drivers and security men and also entrance shall be approached through a ramp for the Physically Handicapped persons together with the stepped entry. 27. The Occupancy Certificate will be considered only after ensuring that the provisions of conditions

vide SI. No. 23, 24, 25 & 26 are provided in the building.

Area (Sq.mt.)

0.00

44.30

44.30

46.87

135.47

135.47

0.00

0.00

44.30

44.30

0.00

135.47

135.47

28. The applicant shall ensure that no inconvenience is caused to the neighbors in the vicinity of construction and that the construction activities shall stop before 10.00 PM and shall not resume the work earlier than 7.00 AM to avoid hindrance during late hours and early morning hours.

29. Garbage originating from Apartments / Commercial buildings shall be segregated into organic and inorganic waste and should be processed in the Recycling processing unit ----- k.g capacity installed at site for its re-use / disposal (Applicable for Residential units of 20 and above and 2000 Sqm and above built up area for Commercial building).

Block USE/SUBUSE Details

Required Parking(Table 7a)

Residential

Parking Check (Table 7b)

Total:

A1 (A1)

Vehicle Type

Total Car

A1 (A1)

Grand Total:

TwoWheeler

Other Parking

Residential

SubUse

Plotted Resi

development

30. The structures with basement/s shall be designed for structural stability and safety to ensure for soil stabilization during the course of excavation for basement/s with safe design for retaining walls and super structure for the safety of the structure as well as neighboring property, public roads and footpaths, and besides ensuring safety of workman and general public by erecting safe barricades.

31. Sufficient two wheeler parking shall be provided as per requirement.

structures which shall be got approved from the Competent Authority if necessary. 33. The Owner / Association of high-rise building shall obtain clearance certificate from Karnataka Fire and Emergency Department every Two years with due inspection by the department regarding working condition of Fire Safety Measures installed. The certificate should be produced to the Corporation

34. The Owner / Association of high-rise building shall get the building inspected by empaneled agencies of the Karnataka Fire and Emergency Department to ensure that the equipment's installed are in good and workable condition, and an affidavit to that effect shall be submitted to the

35. The Owner / Association of high-rise building shall obtain clearance certificate from the Electrical Inspectorate every Two years with due inspection by the Department regarding working condition of Electrical installation / Lifts etc., The certificate should be produced to the BBMP and shall get the renewal of the permission issued that once in Two years.

36. The Owner / Association of the high-rise building shall conduct two mock - trials in the building one before the onset of summer and another during the summer and assure complete safety in respect of fire hazards.

materially and structurally deviate the construction from the sanctioned plan, without previous approval of the authority. They shall explain to the owner s about the risk involved in contravention of the provisions of the Act, Rules, Bye-laws, Zoning Regulations, Standing Orders and Policy Orders of

38. The construction or reconstruction of a building shall be commenced within a period of two (2) years from date of issue of licence. Before the expiry of two years, the Owner / Developer shall give intimation to BBMP (Sanctioning Authority) of the intention to start work in the form prescribed in Schedule VI. Further, the Owner / Developer shall give intimation on completion of the foundation or footing of walls / columns of the foundation. Otherwise the plan sanction deemed cancelled. 39.In case of Development plan, Parks and Open Spaces area and Surface Parking area shall be earmarked and reserved as per Development Plan issued by the Bangalore Development Authority. 40.All other conditions and conditions mentioned in the work order issued by the Bangalore Development Authority while approving the Development Plan for the project should be strictly

41. The Applicant / Owner / Developer shall abide by the collection of solid waste and its segregation as per solid waste management bye-law 2016.

42. The applicant/owner/developer shall abide by sustainable construction and demolition waste

43. The Applicant / Owners / Developers shall make necessary provision to charge electrical

44. The Applicant / Owner / Developer shall plant one tree for a) sites measuring 180 Sqm up to 240 Sqm b) minimum of two trees for sites measuring with more than 240 Sqm. c) One tree for every 240 Sq.m of the FAR area as part thereof in case of Apartment / group housing / multi-dwelling unit/development plan.

sanction is deemed cancelled.

46.Also see, building licence for special conditions, if any. Special Condition as per Labour Department of Government of Karnataka vide ADDENDUM

Applicant / Builder / Owner / Contractor and the construction workers working in the

2. The Applicant / Builder / Owner / Contractor should submit the Registration of establishment and list of construction workers engaged at the time of issue of Commencement Certificate. A copy of the same shall also be submitted to the concerned local Engineer in order to inspect the establishment and ensure the registration of establishment and workers working at construction site or work place. 3. The Applicant / Builder / Owner / Contractor shall also inform the changes if any of the list of

4.At any point of time No Applicant / Builder / Owner / Contractor shall engage a construction worker in his site or work place who is not registered with the "Karnataka Building and Other Construction

Block Structure

Bldg upto 11.5 mt. Ht.

Reqd. Prop. Reqd./Unit Reqd. Prop.

Achieved

Resi.

135.47

46.00 135.47

46.00

Block Land Use

Category

Area (Sq.mt.)

27.50

27.50

0.00

18.50

46.00

135.47

Tnmt (No.)

.Accommodation shall be provided for setting up of schools for imparting education to the children o f construction workers in the labour camps / construction sites.

4. Obtaining NOC from the Labour Department before commencing the construction work is a must.

5.BBMP will not be responsible for any dispute that may arise in respect of property in question.

32. Traffic Management Plan shall be obtained from Traffic Management Consultant for all high rise

and shall get the renewal of the permission issued once in Two years.

Corporation and Fire Force Department every year.

37. The Builder / Contractor / Professional responsible for supervision of work shall not shall not

management as per solid waste management bye-law 2016.

45.In case of any false information, misrepresentation of facts, or pending court cases, the plan

(Hosadaagi Hoodike) Letter No. LD/95/LET/2013, dated: 01-04-2013:

construction site with the "Karnataka Building and Other Construction workers Welfare

workers engaged by him.

workers Welfare Board".

2.List of children of workers shall be furnished by the builder / contractor to the Labour Department

3. Employment of child labour in the construction activities strictly prohibited.

6.In case if the documents submitted in respect of property in question is found to be false or fabricated, the plan sanctioned stands cancelled automatically and legal action will be initiated.



OWNER'S ADDRESS WITH ID NUMBER & CONTACT NUMBER

SRI.M.DEEPAK 1908,11TH CROSS, 19TH MAIN,1ST BLOCK, RAJAJINAGAR, BANGALORE

Color Notes

AREA STATEMENT (BBMP)

Inward No: PRJ/5484/21-22

Nature of Sanction: NEW

Location: RING-II

Ward: Ward-067

AREA DETAILS:

Application Type: Suvarna Parvangi

Proposal Type: Building Permission

Building Line Specified as per Z.R: NA

Planning District: 213-Rajaji Nagar

AREA OF PLOT (Minimum)

NET AREA OF PLOT

COVERAGE CHECK

PROJECT DETAIL:

Authority: BBMP

COLOR INDEX PLOT BOUNDARY ABUTTING ROAD

EXISTING (To be retained) EXISTING (To be demolished)

Permissible Coverage area (75.00 %)

Achieved Net coverage area (58.92 %)

Balance coverage area left (16.08 %)

Allowable TDR Area (60% of Perm.FAR)

Total Perm. FAR area (1.75)

Achieved Net FAR Area (1.36)

Residential FAR (100.00%)

Balance FAR Area (0.39)

Proposed BuiltUp Area

Achieved BuiltUp Area

Proposed FAR Area

BUILT UP AREA CHECK

Approval Date

Premium FAR for Plot within Impact Zone (-)

Permissible F.A.R. as per zoning regulation 2015 (1.75)

Additional F.A.R within Ring I and II (for amalgamated plot -)

Proposed Coverage Area (58.92 %)

PROPOSED WORK (COVERAGE AREA)

VERSION NO.: 1.0.4

Plot Use: Residential

City Survey No.: 16

(A-Deductions)

VERSION DATE: 31/08/2021

Plot SubUse: Plotted Resi development


Land Use Zone: Residential (Main)

Plot/Sub Plot No.: 16(OLD NO.47-B)

PID No. (As per Khata Extract): 14-25-16

BLOCK,RAJAJINAGAR,BANGALORE

Locality / Street of the property: 11 TH CROSS ROAD, 1ST



NAVARANG DR. RAJKUMAR ROAD DR. RAJKUMAR ROAD

KEY PLAN

4th Phase East of Katharigu BSK 3rd Stage. BCC/BL-3.2.3/E-1999/2000-

PROJECT TITLE PROPOSED RESIDENTIAL BUILDING ATSITE NO-16(OLD NO.47-B), 11 TH CROSS ROAD, 1ST BLOCK, RAJAJINAGAR, BANGALORE,

DRAWING TITLE: SRI.M.DEEPAK

SHEET NO:

HORITY:	This approval of Building plan/ Modified date of issue of plan and building licence		
ASSISTANT DIRECTOR			
		WEST	
		date of issue of plan and building licence	date of issue of plan and building licence by the competent authority. ASSISTANT DIRECTOR Bruhat Beng Mahanagara

FAR &Tenement Details Deductions (Area in Sq.mt.) FAR Area Total Built Up No. of Same Area (Sq.mt.)

48.99

48.99

235.58

235.58

StairCase Void Parking

5.12

5.12

27.50

Block SubUse

Plotted Resi

development

Area (Sq.mt.)

13.75

13.75

13.75

(Sq.mt.)

50 - 225

ELEVATION